Memo

To: Board of Directors

From: Harold Schapelhouman, Fire Chief

Date: July 21, 2020

Re: Information regarding homeless encampments and the threat to the community,

environment, the homeless and firefighters

Historical Update:

July 6 2007:

Homeless encampments along the Bay first became a problem and an actual perceived threat to the community when firefighters responded to a two-acre grass fire at the end of Demeter Street in East Palo Alto and discovered a woman who had been killed was living in a cave which was carved into a levee berm along the bay at the origin, or seat, of the fire.

March 28, 2016:

A fast moving, wind driven, thirteen-acre grass fire in wet and green vegetation near University Avenue and Adams Way was started by a homeless man who stated that he was attempting to get revenge against another homeless man, by burning out his encampment and by using fire as a weapon.

The erratic and aggressive nature of this fire coupled with the time of day and location not only impacted rush hour commuter traffic headed to the Dumbarton Bridge, but the fire threatened to burn into a residential neighborhood in East Palo Alto.

After this fire, the Fire District became more aware of homeless encampments in this area and started to pay greater attention to this 60-acre area, which has become known as the "Ravenswood Triangle".

An Almanac news article on the fire can be found at:

https://almanacnews.com/news/2016/03/28/grass-fire-goes-to-second-alarm-near-facebook-in-menlo-park

Aerial Drone footage of the fire can be found at:

https://youtu.be/BQFYm1fKDtE

November 2017 and April 25, 2020:

Firefighters respond to the Ravenswood Triangle for the reports of shooting victims.

An Almanac news article on this incident can be found at:

https://almanacnews.com/news/2020/04/25/menlo-park-man-shot-in-abdomen-but-wont-tell-police-who-did-it

October 2, 2019:

A Cal-Trans worker at the Ravenswood Pump House along Bayfront Expressway was threatened by a man reportedly brandishing a machete. That individual was taken into custody by the CHP. A secondary incident during the same operation involved four Menlo Park Police officers who encountered another man at an encampment in the Ravenswood Triangle who threatened them and was subsequently arrested. (See the video below).

https://abc7news.com/menlo-park-police-confrontation-pd-mppd-homeless-man-arrest/5586503/

May 22 and July 10, 2020 – Current Contradictions:

Sue Dremanns's recent article (attached) titled "Fires point to risky conditions in the Ravenswood Triangle" does a very good job of pointing out the endangered species, environmental contradictions and societal challenges associated with the very existence of these encampments where many of the residents have repeatedly been offered various forms of assistance, but few have wanted to leave.

The term "homelessness" naturally enlists empathy. No one wishes homelessness on anyone else, or to be homeless themselves. Members of the Fire Service will not refuse service and assistance to anyone. Firefighters by their very nature are compassionate individuals, who work in teams and take deep pride in helping others.

With limitations regarding the COVID 19 pandemic guidelines as it applies to the homeless and housing, both Caltrans and the CHP are under new rules which limit their ability to abate hazards and address these encampment issues.

Local law enforcement is also at a disadvantage when it comes to finding support to remove the homeless from areas where they may put both the public, private property, the environment and themselves at risk.

Recent Almanac news articles on the fires can be found at:

May 22, 2020:

https://www.almanacnews.com/news/2020/05/22/blaze-spreading-after-menlo-parkencampment-catches-fire

July 10, 2020:

https://www.paloaltoonline.com/news/2020/07/10/fires-point-to-risky-conditions-in-ravenswood-triangle

Current Challenges and Solutions:

The attached report addresses over 100 responses by the Fire District from 2017 to present. In the first six months of this year, we have responded to 23 fires in the Ravenswood Triangle with the largest occurring on May 22, 2020. Fire Investigators believe some of the recent fires have been intentionally set by new comers to the area, who allegedly, recently were removed from encampments in Redwood City.

President Jones and I have been invited to sit on a joint task force with the City of Menlo Park where we participate in a multi-agency group of stakeholders, focused on helping but ultimately safely removing some 30 to 60 individuals from this environmentally sensitive 60-acre area. We are both supportive and participatory to this process.

As the Fire Chief and your representative, I don't feel constrained by this affiliation and thus continue to work towards encampment abatement, vegetation mitigation measures, and strategic and tactical firefighting engagement strategies that place the safety and success of our firefighters at the forefront of our planning and emergency response processes.

Harold Schapelhouman, Fire Chief

Fires point to risky conditions in Ravenswood Triangle

Homeless encampments threaten protected areas, endangered species

by Sue Dremann / Palo Alto Weekly

Uploaded: Fri, Jul 10, 2020, 6:59 am Updated: Fri, Jul 10, 2020, 2:05 pm

The brown and white sign along Bayfront Expressway in Menlo Park clearly describes the purpose of the open marshland: "Habitat Restoration Area — Environmentally Sensitive Area. Keep Out." But the 60-acre site known as the Ravenswood Triangle is anything but pristine. This year alone, the grass-and-marsh area, most of which is supposed to be protected habitat for endangered species, has been besieged by 23 fires. Since 2017, there have been 77 blazes, according to a report by the Menlo Park Fire Protection District.

The area, which is bounded by Adams Drive, Willow Road, Bayfront Expressway and University Avenue, is littered with debris: mounds of rusting bicycle parts, tires, toilet paper, discarded clothing, boxes, makeshift tents of cardboard, wood and plastic, and other detritus of human habitation. Pit toilets filled with human waste dot the green reeds and tall, tawny grasses hide trip wires that guard the entrance into the approximately 30 illegal homeless encampments, some hidden among shrubs and others dotting the landscape with bright blue tarps and flapping sheets of plastic.

Cars whizzed by on bustling Bayfront Expressway to the Dumbarton Bridge, down University Avenue and up Willow Road on May 22 as firefighters worked hotspots from a 10-acre fire. A flock of geese poked their heads up out of the reeds, watching intently as crews in yellow vests doused the smoke with hoses and a dozer cut fire breaks to prevent future fires from spreading quickly.

Offices and businesses at the Menlo Business Park, just steps away, abut the Triangle, and just beyond them are homes. Black scars across the land showed how close the flames came to licking the sides of the warehouses and buildings.

Commuters stuck in traffic get a ringside seat to the happenings in the marsh, but few likely know about the area's protected status and the pollution that seeps into the ground or that mingles with rainwater during winter storms and is carried away into San Francisco Bay. Pumps drain the area to keep it from flooding the business park — a concession after a long legal battle to protect the park from flooding during the storms.

The pollution being generated at the Triangle is a direct violation of the federal Clean Water Act, which prohibits so-called nonpoint source pollution — pollution that can enter waterways and storm drains from non-industrial sources where the point of discharge is more diffuse and not from a specific source such as a business.

But who takes responsibility for the mess and environmental degradation — and the safety of the homeless, whom fire officials fear could be injured or killed in a fast-moving fire?

Menlo Park fire Chief Harold Schapelhouman has been trying to get answers. The property is a patchwork of ownership and easements, among them San Mateo County Transportation Authority (SamTrans), the California Department of Transportation (Caltrans), Pacific Gas & Electric, Facebook and the Kavanaugh-O'Brien tract.

The number of fires has been rising over the past few years, according to a May report from the fire district on the "Encampment Area on Bayfront from Willow, to University Ave." In 2017, the area had four fires. There were 19 blazes in 2018 and 31 in 2019.

About six weeks ago, Menlo Park Mayor Cecilia Taylor convened a subcommittee to address the issue after the May 22 blaze threatened nearby commercial structures. Finding solutions isn't easy, however. The Triangle and its homeless encampments are a thorny issue, said leaders of environmental groups.

The welfare of wildlife and the health of Baylands ecosystems is pitted against the very real human needs of people who have become homeless mainly due to a lack of affordable and low-income housing, health and mental health issues. As one environmental advocate put it, no one wants to simply kick the homeless out with no place for them to go.

Yet, their continued presence is compromising the health of the estuary and violating federal law. The site is not only within the boundary of the U.S. Fish and Wildlife Service's wildlife recovery for the protected salt marsh harvest mouse and the California (Ridgway's) clapper rail, it is also adjacent to the Don Edwards San Francisco Bay National Wildlife Refuge. The Triangle's wetlands, now mostly dry, are fed by the Ravenswood Slough, which is connected to San Francisco Bay and adjacent wetlands areas.

Rhonda Coffman, Menlo Park deputy community development director, said in an email that public agencies such as Caltrans and SamTrans are responsible for Clean Water Act compliance.

"If we have information about encampments occurring on private property, we can investigate this further in regard to the monitoring (of) nonpoint source pollution or potential Clean Water Act violations," she said.

Caltrans is the largest property owner. The agency purchased about 47 acres in the Triangle for about \$350,000 as part of 200 acres of wetlands on both sides of the bay for constructing the Dumbarton Bridge. The purchase was to offset loss of wetlands and tidal marsh

taken for the bridge approaches, according to a 1988 mitigation report analysis of San Francisco Bay tideland restoration projects by the San Francisco Bay Conservation and Development Commission.

Caltrans further noted its responsibility last week.

"It, in part, compensates and provides habitat in perpetuity for the salt marsh harvest mouse and other various animals that would use the habitat," Caltrans District 4 said in an email through spokesman Alejandro Lopez.

As for what Caltrans is doing to protect its property from human habitation, fire, ecosystem degradation and nonpoint source pollution, Lopez said the site is not being cleaned during the coronavirus pandemic so that Caltrans' workers are not put in danger.

He did not respond to follow-up questions about why Caltrans allowed the encampments on its property far prior to the COVID-19 outbreak, nor did Caltrans respond to a question regarding the department's requirements for cleanup under the Clean Water Act and compliance with the Statewide Storm Water Permit and Waste Discharge requirements. The statewide 2015-19 Trash Provisions of the Storm requirements for Caltrans to prevent significant trash discharge that could impact waterways through storm runoff.

On Feb. 13, 2019, the San Francisco Bay Regional Water Quality Control Board voted unanimously to approve a "cease and desist" order against Caltrans to speed up trash removal through the year 2026 from 8,800 identified acres or face \$25,000-a-day fines. Caltrans must also address trash in its other locations, identified by visual assessments to be conducted through 2030, according to the order. It's not clear if the Triangle is among the identified acreage.

In a <u>January 2019 letter</u> to the San Francisco Bay Regional Quality Control Board regarding the order, environmental advocates San Francisco Baykeeper noted the reticence of public enforcement agencies to clash with social welfare issues:

"There is currently little incentive for Caltrans to enhance lines of communication with local governments or social service providers, let alone conduct cleanups of active homeless encampments — and local communities refuse to patrol or enforce illegal camping on Caltrans ROWs due to real or perceived lack of jurisdiction. In cities with the most acute homeless crises, Caltrans ROWs and urban creeks have become de-facto homeless shelters," the letter states.

"Unfortunately, homelessness lies at the heart of some of the most serious water quality issues in our region. If the Water Board is serious about trash management, and restoring or reducing harm to urban creeks, permits must require greater action to compel enforcement of existing laws related to illegal camping and dumping, while increasing the availability of social services and coordination with providers."

Keith Lichten, division chief for the Regional Water Quality Control Board's watershed management division, said the agency issues water-discharge permits that require trash control. The permits allow municipalities, industries and agencies to drain water through storm drains and pumping during rains or the course of their operations. The permits give the control board leverage for the permitees to manage their trash and hazardous waste.

When it comes to addressing homeless populations, the water board is looking to collaborate with agencies and city staff. Lichten said his agency is working collaboratively with Menlo Park to address the issue. The problem is not isolated to Menlo Park but stretches throughout the Bay Area, he said. Some cities are taking creative approaches.

"The city of Oakland looked at a combination of leased land, Caltrans property and the Kaiser Convention Center to create community cabins," he said. The city offers limited services such as portable toilets and washing stations and works with nonprofit organizations to provide services.

East Palo Alto has addressed one aspect of homelessness by using a municipal location for a "safe parking" program where people in recreational vehicles receive vouchers to discharge their waste tanks at a legitimate station, and have access to portable toilets, showers and social service programs to find housing and address other needs. The program helped reduce thousands of gallons of waste and trash from the street and storm drain.

In Menlo Park, Coffman said a coordinated homeless outreach has been ongoing by multiple agencies and is conducted several times each week with the goal of connecting them to support services and resources to get them into stable housing.

Taylor, Menlo Park's mayor, said the new subcommittee on the Triangle includes herself, Councilman Ray Mueller, city staff, Caltrans, the California Highway Patrol, the Menlo Park Fire Protection District and nonprofit service providers, including the county Health Department, Ravenswood Family Clinic, Project WeHope, LifeMoves and pastors from local churches.

On Monday, the subcommittee met to discuss ways to protect the environment and the health and safety of the encampment dwellers. Members hope to streamline communication regarding dangerous situations so that first responders and firefighters can gain easy access. Potentially, they might add amenities such as wash stations and portable toilets as short-term solutions, she said.


"My goal is to have no one living there at the end of the year. Where they would live is a big question," Taylor said in a phone interview on Tuesday.

Schapelhouman, who said he is always concerned about the safety of the encampment dwellers and surrounding community, said on

"There are more resources dedicated to this than anything I've ever seen. But what does that translate to? At some point talk needs to stop and action needs to take over," he said. "At the end of the day, it's a fire risk; it's a life-safety risk."

© 2020 Palo Alto Online. All rights reserved.



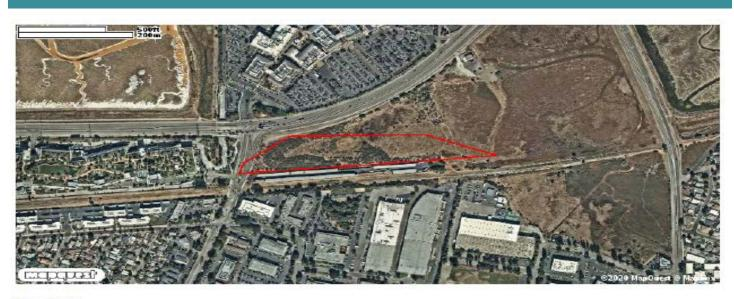


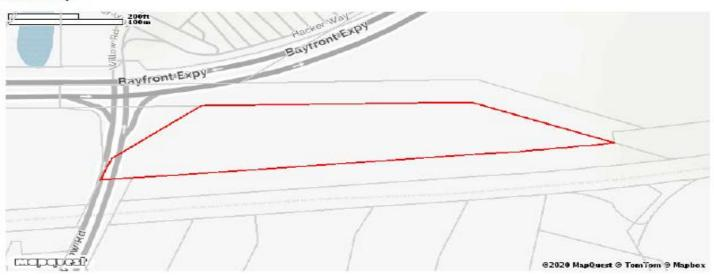
Every year, the call volume has continued to increase for fires and medical calls.

Due to the unauthorized encampment area

This report includes all incidents we have responded to since 2017. The report includes maps with parcel details. Photos including drone footage, can be found in a separate file.

PARCEL INFORMATION





Property Address	1520 Willow Rd – Rear of at Bayfront / Willow
Owner Name	State of California
Mailing Address	
Contact Number	
Email	
Lot Acres / SqFt	8.980 acres / 391,191





Property Address	1520 Willow Rd, Menlo Park CA 94025-1416
Owner Name	Deesoren Properties LLC
Mailing Address	
Contact Number	
Email	
Lot Acres / SqFt	4.264 / 185,752





Property Address	Bayfront, Menlo Park
Owner Name	State of California
Mailing Address	
Contact Number	
Email	
Lot Acres / SqFt	25.290 / 1,101,640





Property Address	Bayfront - University
Owner Name	State of California
Mailing Address	
Contact Number	
Email	
Lot Acres / SqFt	12.757 / 555,730

Total Encampments Medical Calls = 24 Total Encampments Fire Calls = 77 Total Fire Investigations = 3

2020: Fires (23), Medicals (10), Investigations (2)

FDID	Inci_no	EXP_NO ALM_DATE	ALM_TIME	STATION	ADDRESS INCI	_ТҮРЕ	DESCRIPTION
41050	20-000013	0 01/01/20	15:42:28	77	BAYFRONT EXY	321	EMS call, excluding vehicle accident with injury
<mark>41050</mark>	20-0000206	0 01/10/20	15:15:31	2	BAYFRONT EXY /East Palo Alto	651	Smoke scare, odor of smoke
41050	20-0000425	0 01/19/20	17:15:05	2	BAYFRONT EXY & EB UNIVERSIT	Г 600	Good intent call, Other
<mark>41050</mark>	20-0000487	0 01/22/20	12:00:29	2	BAYFRONT EXY /East Palo Alto	1601	Landscape Fire
<mark>41050</mark>	20-0000792	0 02/02/20	16:53:26	77	BAYFRONT EXY & WILLOW RD	151	Outside rubbish, trash or waste fire
41050	20-0000808	0 02/03/20	09:58:53	2	BAYFRONT EXY /East Palo Alto	320	Emergency medical service, other
<mark>41050</mark>	20-0000858	0 02/05/20	07:31:35	2	BAYFRONT EXY /East Palo Alto	5311	Smoke or odor investigation
<mark>41050</mark>	20-0000856	0 02/05/20	07:03:46	77	BAYFRONT EXY	651	Smoke scare, odor of smoke
<mark>41050</mark>	20-0001064	0 02/13/20	08:15:12	77	BAYFRONT EXY & WILLOW RD	653	Smoke from barbecue, tar kettle
<mark>41050</mark>	20-0001222	0 02/20/20	14:37:45	77	BAYFRONT EXY & EB UNIVERSIT	Г 5311	Smoke or odor investigation
<mark>41050</mark>	20-0001270	0 02/22/20	19:38:29	2	BAYFRONT EXY & EB UNIVERSIT	Г 5311	Smoke or odor investigation
<mark>41050</mark>	20-0001361	0 02/26/20	11:49:44	2	BAYFRONT EXY /East Palo Alto	5311	Smoke or odor investigation
41050	20-0001689	0 03/09/20	18:06:40	2	BAYFRONT EXY /East Palo Alto	320	Emergency medical service, other
41050	20-0001897	0 03/19/20	09:10:13	77	BAYFRONT EXY /East Palo Alto	500	Service Call, other
<mark>41050</mark>	20-0002050	0 03/27/20	05:50:47	2	BAYFRONT EXY /East Palo Alto	651	Smoke scare, odor of smoke
41050	20-0002182	0 04/04/20	04:05:21	77	1520 WILLOW RD	311	Medical assist, assist EMS crew

<u>KEY</u>

Total Encampments Medical Calls = 24

Total Encampments Fire Calls = 77

Total Fire Investigations = 3

Record of Calls Caused by Unauthorized Encampments (2017-2020) Record of Fire Investigations Caused by Unauthorized Encampments (2018-2020)

FDID	INCI_NO	EXP_NO ALM_DATE	ALM_TIME	STATION	ADDRESS INC	_TYPE	DESCRIPTION
41050	20-0002591	0 04/25/20	11:14:04	77	1520 WILLOW RD	321	EMS call, excluding vehicle accident with injury
41050	20-0002623	0 04/26/20	05:38:04	5	BAYFRONT EXY	510	Person in distress, Other
<mark>41050</mark>	20-0002966	0 05/12/20	23:16:18	2	BAYFRONT EXY & UNIVERSITY	160	Special outside fire, Other
		05/13/20	24:00:00	PR1D	BAYFRONT EXY & UNIVERSITY		Fire Investigation
<mark>41050</mark>	20-0003103	0 05/19/20	09:04:23	2	BAYFRONT EXY & WILLOW	150	Outside rubbish fire, Other
<mark>41050</mark>	20-0003117	0 05/19/20	18:31:20	77	BAYFRONT EXY & WILLOW RD	142	Brush or brush-and-grass mixture fire
<mark>41050</mark>	20-0003165	0 05/22/20	11:15:16	2	1520 WILLOW RD		Brush or brush-and-grass mixture fire
		05/22/20		PR1B	Behind UPS-1520 Willow Rd		Fire Investigation of large grass fire
<mark>41050</mark>	20-0003175	0 05/22/20	18:15:33	77	BAYFRONT EXY & EB UNIVERS	5311	Smoke or odor investigation
41050	20-0003187	0 05/23/20	07:53:07	2	BAYFRONT EXY /East Palo Alto	553	Public service
41050	20-0003189	0 05/23/20	12:04:13	77	BAYFRONT EXY	320	Emergency medical service, other
<mark>41050</mark>	20-0003202	0 05/24/20	00:43:01	77	1520 WILLOW RD	5311	Smoke or odor investigation
<mark>41050</mark>	20-0003248	0 05/25/20	19:47:44	2	BAYFRONT EXY & EB UNIVERSI	5311	Smoke or odor investigation
<mark>41050</mark>	20-0003259	0 05/26/20	10:37:14	2	1355 ADAMS CT		
<mark>41050</mark>	20-0003476	0 06/04/20	13:03:03	77	BAYFRONT EXY	5311	Smoke or odor investigation
<mark>41050</mark>	20-0003782	0 06/17/20	23:43:44	77	BAYFRONT EXY / East Palo Alto	480	Attempted burning, illegal action, Other
<mark>41050</mark>	20-0003813	0 06/19/20	04:11:15	2	BAYFRONT EXY / East Palo Alto	561	Unauthorized burning

KEY

Record of Calls Caused by Unauthorized Encampments (2017-2020) Record of Fire Investigations Caused by Unauthorized Encampments (2018-2020) Total Encampments Medical Calls = 24 Total Encampments Fire Calls = 77 Total Fire Investigations = 3

<mark>41050</mark>	20-0003877	0 06/21/20	13:32:10	77	BAYFRONT EXY	142	Brush or brush-and-grass mixture fire
<mark>41050</mark>	20-0004059	0 06/29/20	12:32:09	77	WILLOW RD & BAYFRONT EXPY	143	Grass fire

2019: Fires (31), Medicals (8), Investigations (0)

FDID	Inci_no	EXP_NO ALM_DATE	ALM_TIME	STATION	Address Inc	CI_TYPE	DESCRIPTION
41050	19-0000233	0 01/10/19	16:35:55	77	1520 WILLOW RD	321	EMS call, excluding vehicle accident with injury
<mark>41050</mark>	19-0000443	0 01/17/19	20:48:32	2	1355 ADAMS CT /East Palo Alt	o 150	Outside rubbish fire, Other
<mark>41050</mark>	19-0000924	0 02/05/19	17:47:37	77	BAYFRONT EXY & WILLOW RD	5311	Smoke or odor investigation
41050	19-0001657	0 03/06/19	10:06:23	77	BAYFRONT EXY	321	EMS call, excluding vehicle accident with injury
<mark>41050</mark>	19-0001868	0 03/14/19	08:36:45	77	BAYFRONT EXY & MARSH RD	5311	Smoke or odor investigation
<mark>41050</mark>	19-0001864	0 03/14/19	05:06:00	77	1520 WILLOW RD	151	Outside rubbish, trash or waste fire
41050	19-0002460	0 04/07/19	18:23:49	77	BAYFRONT EXY	321	EMS call, excluding vehicle accident with injury
<mark>41050</mark>	19-0002889	0 04/23/19	22:50:30	2	1355 ADAMS CT /East Palo Alt	o 5311	Smoke or odor investigation
<mark>41050</mark>	19-0003005	0 04/28/19	16:47:21	77	BAYFRONT EXY & EB UNIVERSI	5311	Smoke or odor investigation
<mark>41050</mark>	19-0003086	0 04/30/19	21:44:12	77	1355 ADAMS CT	142	Brush or brush-and-grass mixture fire
<mark>41050</mark>	19-0003353	0 05/11/19	16:47:57	2	BAYFRONT EXY /east palo alto	151	Outside rubbish, trash or waste fire
<mark>41050</mark>	19-0003686	0 05/24/19	11:08:45	77	1355 ADAMS CT	100	Fire, Other
<mark>41050</mark>	19-0003768	0 05/28/19	12:25:26	2	BAYFRONT EXY	143	Grass fire
<mark>41050</mark>	19-0003923	0 06/03/19	10:34:32	1	BAYFRONT EXY	142	Brush or brush-and-grass mixture fire
41050	19-0003965	0 06/04/19	21:16:51	77	BAYFRONT EXY	321	EMS call, excluding vehicle accident with injury

Total Encampments Medical Calls = 24

Total Encampments Fire Calls = 77

Total Fire Investigations = 3

FDID	INCI_NO	EXP_NO ALM_DATE	ALM_TIME	STATION	Address I	NCI_TYPE	DESCRIPTION
<mark>41050</mark>	19-0003967	0 06/04/19	22:28:36	77	BAYFRONT EXY	151	Outside rubbish, trash or waste fire
<mark>41050</mark>	19-0004583	0 06/27/19	23:57:42	2	BAYFRONT EXY & EB UNIVER	RSI 143	Grass fire
41050	19-0004573	0 06/27/19	12:44:34	77	BAYFRONT EXY & WILLOW F	RD 321	EMS call, excluding vehicle accident with injury
<mark>41050</mark>	19-0004649	0 07/01/19	09:45:53	2	BAYFRONT EXY /East Palo Al	to 143	Grass fire
41050	19-0004802	0 07/07/19	15:26:53	77	BAYFRONT EXY	320	Emergency medical service, other
<mark>41050</mark>	19-0004892	0 07/11/19	03:30:43	2	1355 ADAMS CT /East Palo A	Alto 5311	Smoke or odor investigation
<mark>41050</mark>	19-0005585	0 08/08/19	07:36:32	2	1355 ADAMS CT /East Palo A	Alto 142	Brush or brush-and-grass mixture fire
41050	19-0005761	0 08/14/19	15:39:09	2	BAYFRONT EXPY & EB UNIVE	ERS 321	EMS call, excluding vehicle accident with injury
<mark>41050</mark>	19-0006120	0 08/27/19	09:12:23	77	BAYFRONT EXY /East Palo Al	to 5311	Smoke or odor investigation
41050	19-0006664	0 09/18/19	08:34:24	77	BAYFRONT EXY	321	EMS call, excluding vehicle accident with injury
<mark>41050</mark>	19-0006941	0 09/28/19	16:54:02	2	BAYFRONT EXY /East Palo Al	to 150	Outside rubbish fire, Other
<mark>41050</mark>	19-0007073	0 10/04/19	08:25:30	77	BAYFRONT EXY & WILLOW F	RD 5311	Smoke or odor investigation
<mark>41050</mark>	19-0007298	0 10/11/19	18:07:01	77	BAYFRONT EXY & UNIVERSIT	Y 5311	Smoke or odor investigation
<mark>41050</mark>	19-0007350	0 10/13/19	08:22:43	2	BAYFRONT EXY & WILLOW F	RD 5311	Smoke or odor investigation
<mark>41050</mark>	19-0007653	0 10/25/19	12:04:40	77	BAYFRONT EXY	5311	Smoke or odor investigation
<mark>41050</mark>	19-0007742	0 10/28/19	08:43:20	77	1520 WILLOW RD	5311	Smoke or odor investigation
<mark>41050</mark>	19-0007837	0 10/31/19	14:28:30	2	BAYFRONT EXY & EB UNIVER	RSI 5311	Smoke or odor investigation
<mark>41050</mark>	19-0007849	0 11/01/19	05:49:20	1	BAYFRONT EXY & WILLOW F	RD 143	Grass fire
<mark>41050</mark>	19-0007910	0 11/03/19	17:21:45	77	BAYFRONT EXY	5311	Smoke or odor investigation
<mark>41050</mark>	19-0007973	0 11/06/19	08:32:27	2	BAYFRONT EXY & EB UNIVER	RSI 5311	Smoke or odor investigation

KEY
Total Encampments Medical Calls = 24
Total Encampments Fire Calls = 77
Total Fire Investigations = 3

FDID	INCI_NO	EXP_NO ALM_DATE	ALM_TIME	STATION	ADDRESS INC	_TYPE	DESCRIPTION
<mark>41050</mark>	19-0008269	0 11/18/19	16:23:53	77	1520 WILLOW RD	5311	Smoke or odor investigation
<mark>41050</mark>	19-0008325	0 11/20/19	11:24:41	77	BAYFRONT EXY & WILLOW RD	5311	Smoke or odor investigation
<mark>41050</mark>	19-0008439	0 11/25/19	07:00:59	77	BAYFRONT EXY	651	Smoke scare, odor of smoke
<mark>41050</mark>	19-0008854	0 12/09/19	21:50:11	77	BAYFRONT EXY & WILLOW RD	142	Brush or brush-and-grass mixture fire
41050	19-0009094	0 12/20/19	10:41:26	77	BAYFRONT EXY & EB UNIVERSI	5311	Smoke or odor investigation

2018: Fires (19), Medicals (2), Investigations (1)

FDID	INCI_NO	EXP_NO ALM_DATE	ALM_TIME	STATION	ADDRESS	INCI_TYPE	DESCRIPTION
41050	18-0001392	0 02/28/18	14:36:26	77	BAYFRONT EXY	321	EMS call, excluding vehicle accident with injury
41050	18-0001811	0 03/17/18	11:47:37	77	BAYFRONT EXY	5311	Smoke or odor investigation
41050	18-0002617	0 04/21/18	20:30:39	2	BAYFRONT EXY	321	EMS call, excluding vehicle accident with injury
41050	18-0002992	0 05/09/18	22:47:41	77	1520 WILLOW RD	151	Outside rubbish, trash or waste fire
		06/06/18		PR1D	1540 Willow Rd		Initial investigation of problematic fires
41050	18-0003713	0 06/09/18	01:50:49	77	1520 WILLOW RD	5311	Smoke or odor investigation
41050	18-0004176	0 06/28/18	19:10:34	2	BAYFRONT EXY	151	Outside rubbish, trash or waste fire
<mark>41050</mark>	18-0004256	0 07/01/18	13:37:57	77	1520 WILLOW RD	561	Unauthorized burning
<mark>41050</mark>	18-0004664	0 07/17/18	23:44:44	77	BAYFRONT EXY	140	Natural vegetation fire, Other
<mark>41050</mark>	18-0005454	0 08/21/18	11:27:12	77	1 Bayfront	142	Brush or brush-and-grass mixture fire
<mark>41050</mark>	18-0006145	0 09/18/18	11:10:28	2	1 Bayfront	151	Outside rubbish, trash or waste fire
41050	18-0006154	0 09/18/18	14:18:30	2	1520 WILLOW RD	142	Brush or brush-and-grass mixture fire
41030	18-0000134	0 03/10/10	14.18.30	۷	1320 WILLOW ND	142	brush of brush-and-grass mixture me
<mark>41050</mark>	18-0005998	0 09/12/18	09:21:28	77	1520 WILLOW RD	5311	Smoke or odor investigation
<mark>41050</mark>	18-0007552	0 11/13/18	07:45:55	77	BAYFRONT EXY	151	Outside rubbish, trash or waste fire

KEY
Total Encampments Medical Calls = 24
Total Encampments Fire Calls = 77
Total Fire Investigations = 3

FDID	INCI_NO	EXP_NO ALM_DATE	ALM_TIME	STATION	ADDRESS INCI	_TYPE	DESCRIPTION
<mark>41050</mark>	18-0007736	0 11/20/18	16:46:38	2	BAYFRONT EXP & UNIVERSITY	5311	Smoke or odor investigation
<mark>41050</mark>	18-0007742	0 11/21/18	00:59:49	77	1520 WILLOW RD	480	Attempted burning, illegal action, Other
<mark>41050</mark>	18-0007833	0 11/25/18	08:16:08	2	BAYFRONT EXY	5311	Smoke or odor investigation
<mark>41050</mark>	18-0007999	0 12/02/18	15:46:28	2	BAYFRONT EXY / East Palo Alto	321	EMS call, excluding vehicle accident with injury
<mark>41050</mark>	18-0008148	0 12/08/18	08:24:52	77	BAYFRONT EXY & WILLOW RD	5311	Smoke or odor investigation
<mark>41050</mark>	18-0008342	0 12/15/18	20:19:05	77	BAYFRONT EXY & WILLOW RD	5311	Smoke or odor investigation
<mark>41050</mark>	18-0008425	0 12/18/18	15:46:08	77	BAYFRONT EXY & WILLOW RD	151	Outside rubbish, trash or waste fire
<mark>41050</mark>	18-0008682	0 12/29/18	01:19:02	77	BAYFRONT EXY & WILLOW RD	151	Outside rubbish, trash or waste fire

Total Encampments Medical Calls = 24

Total Encampments Fire Calls = 77

Total Fire Investigations = 3

2017: Fires (4), Medicals (4), Investigations (0)

FDID	INCI_NO	EXP_NO ALM_DATE	ALM_TIME	STATION	Address	INCI_TYPE	DESCRIPTION
41050	17-0008751	0 12/16/17	23:22:11	2	1520 WILLOW RD	321	EMS call, excluding vehicle accident with injury
41050	17-0004877	0 07/17/17	13:02:38	77	1520 WILLOW RD	321	EMS call, excluding vehicle accident with injury
41050	17-0004397	0 06/26/17	22:51:30	2	1520 WILLOW RD	321	EMS call, excuding vehicle accident with injury
<mark>41050</mark>	17-0002580	0 04/18/17	08:10:40	2	BAYFRONT EXY	142	Brush or brush-and-grass mixture fire
41050	17-0003617	0 05/28/17	09:56:58	77	BAYFRONT EXY	321	EMS call, excluding vehicle accident with injury
<mark>41050</mark>	17-0003920	0 06/09/17	11:20:17	2	BAYFRONT EXY	150	Outside rubbish fire, Other
<mark>41050</mark>	17-0007675	0 11/05/17	12:04:28	77	BAYFRONT EXY	150	Outside rubbish fire, Other
<mark>41050</mark>	17-0000390	0 01/15/17	07:08:29	77	1520 WILLOW RD	5311	Smoke or odor investigation